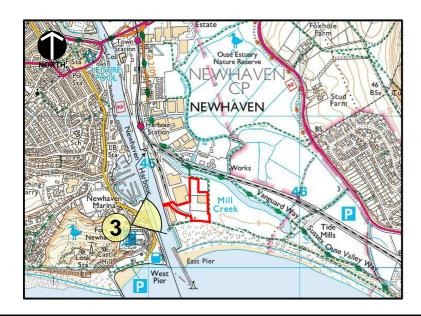



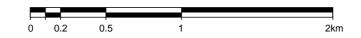
Viewpoint Location 3: Showing Stage 1 development



Viewpoint Location 3: Showing Stage 2 development







Based upon the Ordnance Survey maps with the permission of the controller of Her Majesty's Stationery Office, © Crown Copyright reserved. Licence number AR100019096.

OS Raster; August 2016.

Brett Group



Project: Landscape and Visual Impact Assessment

Proposed aggregate importation and processing and the preparation and manufacture of value added products Fisher's Wharf East Quay, Newhaven Port

Viewpoint Analysis, Viewpoint Location 3 From car park near Fort Newhaven (Stage 1 and 2)

I	CAD Ref:	Ve
l	PN1081-D6v4	

Map 1:25,000 Print at A3 RB

August 2017

bright & associates landscape and environmental consultants Pear Tree House Dovaston Oswestry Shropshire SY10 8DP 01691 682 773 www.bright-associates.co.uk

Figure L-V3B (Rev A)